# THE LOCAL GOVERNMENT BOUNDARY COMMISSION FOR ENGLAND

# **ELECTORAL REVIEW OF NORTH WEST LEICESTERSHIRE**

Final recommendations for ward boundaries in the district of North West Leicestershire February 2025 Sheet 1 of 1

Boundary alignment and names shown on the mapping background may not be up to date. They may differ from the latest boundary information applied as part of this review.

This map is based upon Ordnance Survey material with the permission of Ordnance Survey on behalf of the Keeper of Public Records © Crown copyright and database right. Unauthorised reproduction infringes Crown copyright and database right. The Local Government Boundary Commission for England GD100049926 2025.

### **KEY TO PARISH WARDS**

#### ASHBY DE LA ZOUCH CP

- A BLACKFORDBY
- **B** CASTLE
- C HASTINGS
- D HOLYWELL
- E IVANHOE
- F MONEY HILL G WILLESLEY

### ASHBY WOULDS CP

H ALBERT VILLAGE

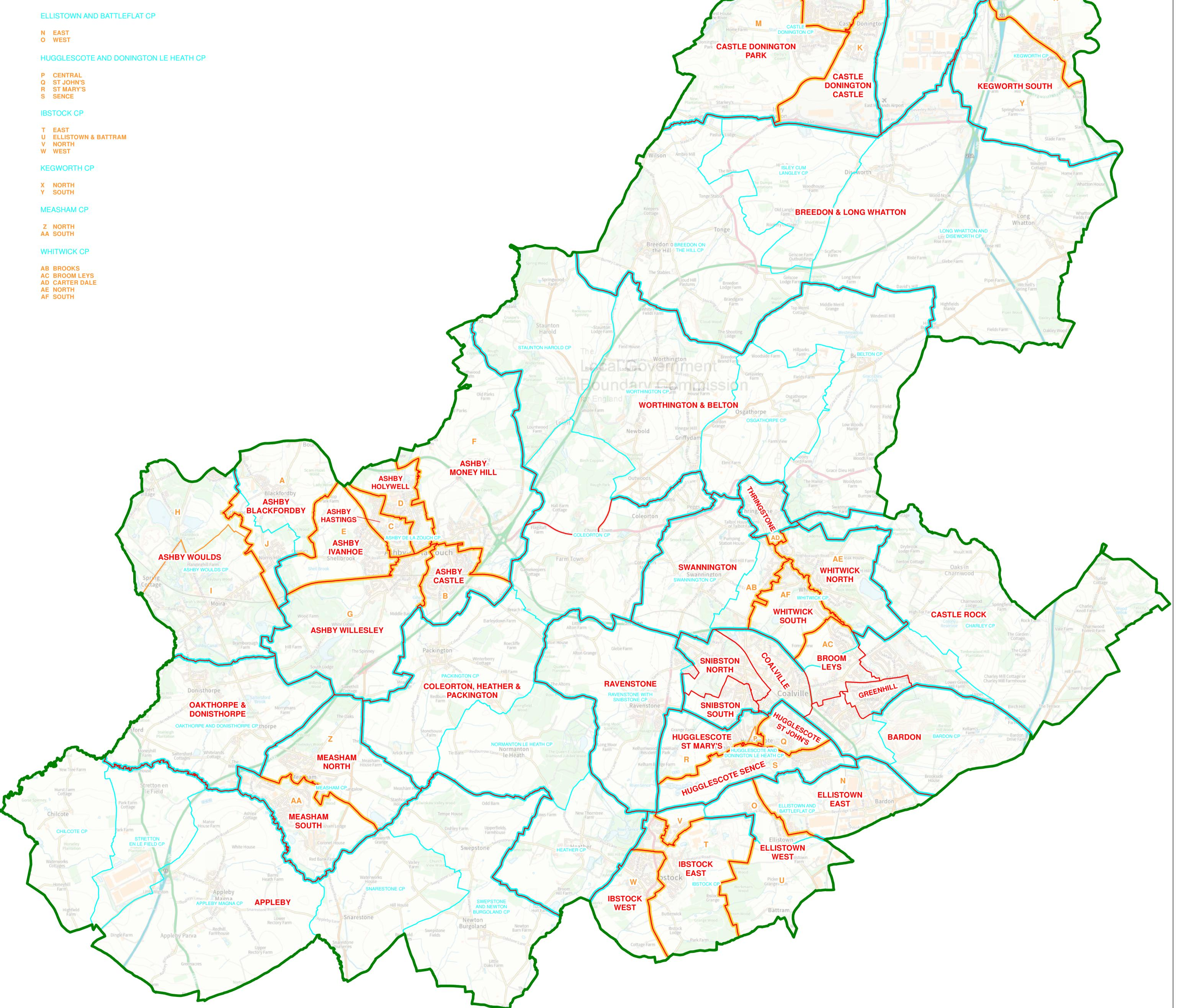
- I MOIRA
- J NORRIS HILL

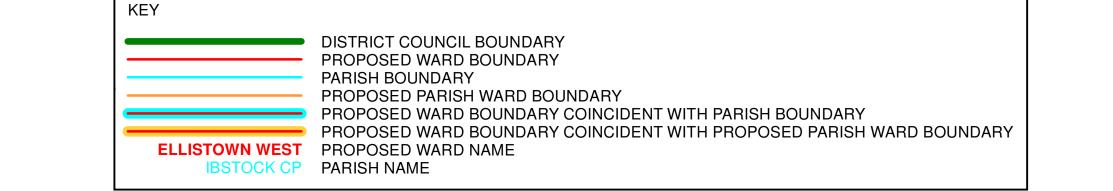
#### CASTLE DONINGTON CP

K CASTLE

L CENTRAL

M PARK





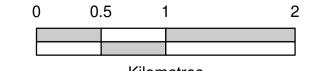
**KEGWORTH NORTH &** 

**DALEACRE HILL** 

Lockington

CASTLE

DONINGTON CENTRAL



Kilometres 1 cm = 0.2925 km